Level 2 Action Alternatives

Alternative 1 - US 6 Improved Two Through Lanes



Alternative 2 - US 6 Three Through Lanes Planning Envelope Direction of Travel Parcel Boundary Historic Structure Historic Ditch Proposed Park Potential Noise Impact Receiver

Alternative 3 - US 6 Four Through Lanes <u>Legend</u> Planning Envelope Direction of Travel Parcel Boundary A Historic Structure Historic Ditch Proposed Park Potential Hazardous Materials Site (Dot indicates address of property, not specific

Alternative 4 - US 6 Three Lane with Reversible Lane

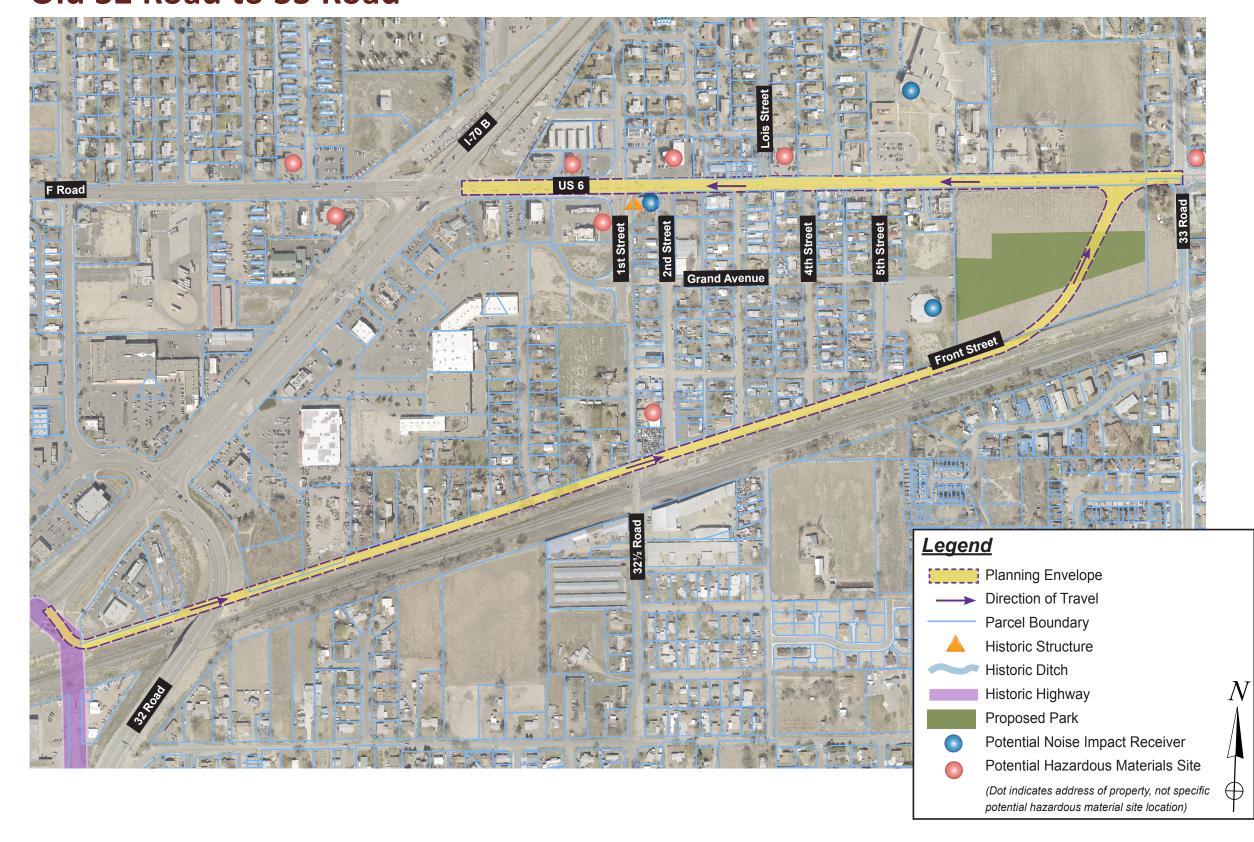


Alternative 10 - Front Street/US 6 One-Way Couplet, Old 32 Road to 33 Road

Potential Hazardous Materials Site

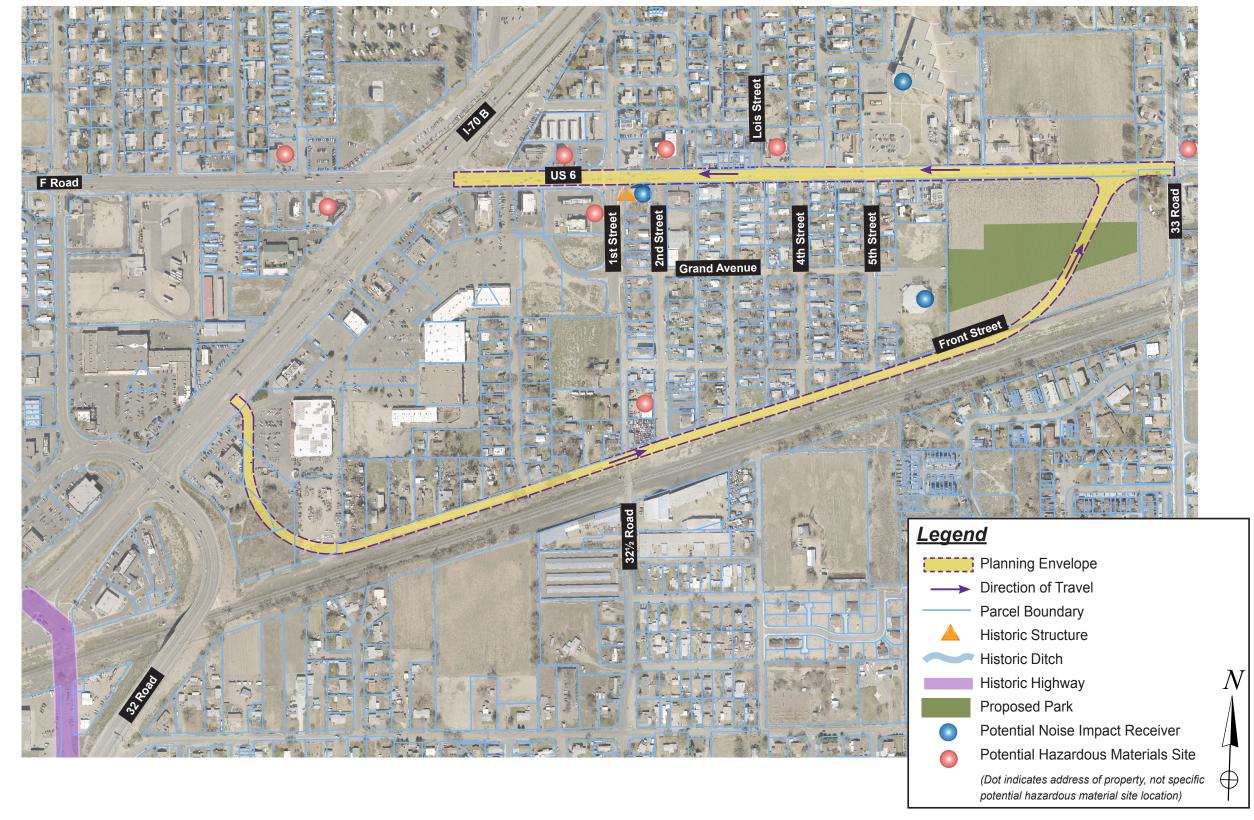
(Dot indicates address of property, not specific

potential hazardous material site location)

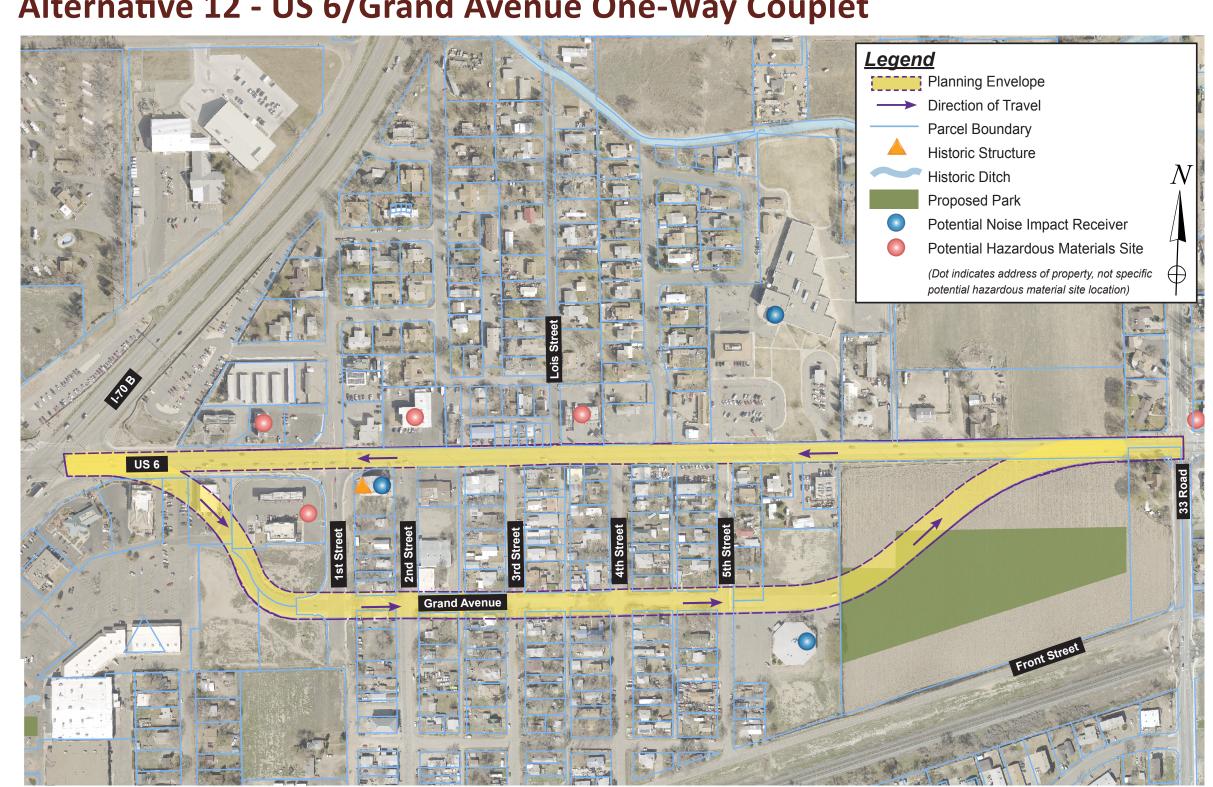


Alternative 11 - Front Street/US 6 One-Way Couplet at **Peach Tree Center**

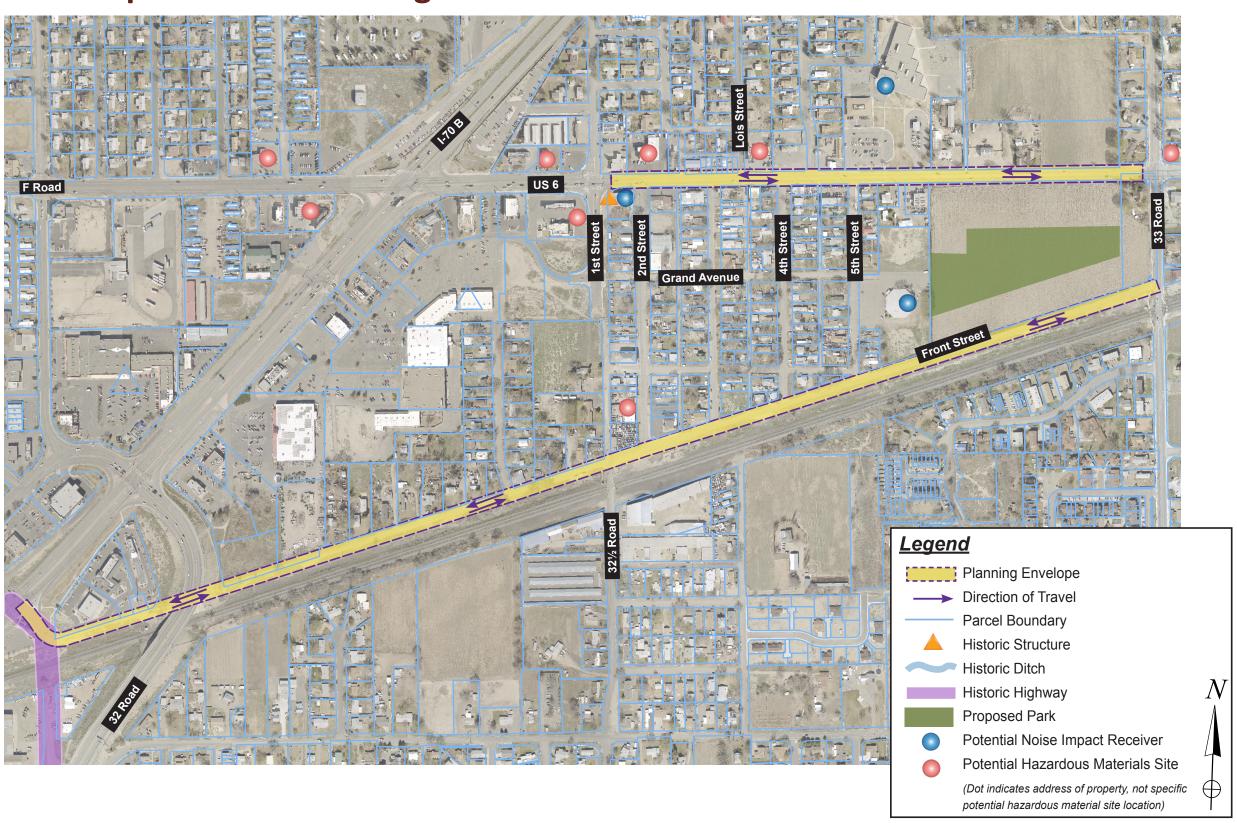
potential hazardous material site location)



Alternative 12 - US 6/Grand Avenue One-Way Couplet



Alternative 16 - Front Street Connection Two-Way with US 6 Improved Two Through Lanes



Alternative 17 - Front Street Connection One-Way Eastbound with US 6 Improved Two Through Lanes

